Why Transportation Policy Matters & the Route 9 Active Transportation Project

for Mr Wood's "You Break It, You Make It," The Masters School by Daniel Convissor, Director, Bike Tarrytown with Rob Baron, Dobbs Ferry Traffic Committee January 27, 2023

Every Person Needs Transportation Every Day



Our Need for Transportation



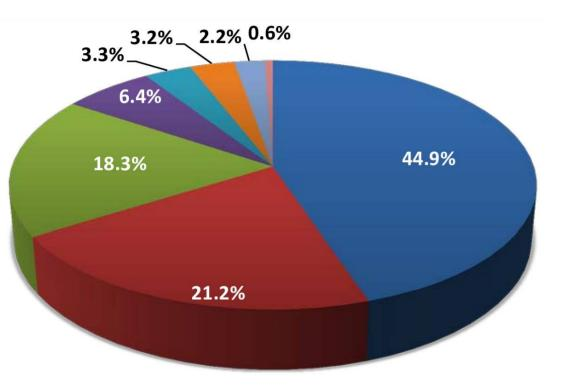












Climate Emergency

- Transportation Energy Consumption
 Residential Energy Consumption
- Commercial Energy Consumption
 Industrial Energy Consumption
- Industrial Processes
- Energy Generation and Supply
- Waste Management
- Agriculture

(NYSERDA, "Mid-Hudson Regional Greenhouse Gas Emissions Inventory," 2012)





George Etheredge, NY Times

Air Pollution

Tailpipe emissions

- nitrogen oxides
- sulfur dioxide
- hydrocarbons
- benzene

Tire & Brake Dust

30,000 premature deaths / yr

BIKETARRYTOWN



New Castle News Online

Water Pollution

Lubricants & Fuel

Tire & Brake Dust

Salt from snow removal

Heat from pavement

Surges of road runoff floods rivers, overflows sewage plants



Noise Pollution

Engines Tires rolling Potholes & Bumps



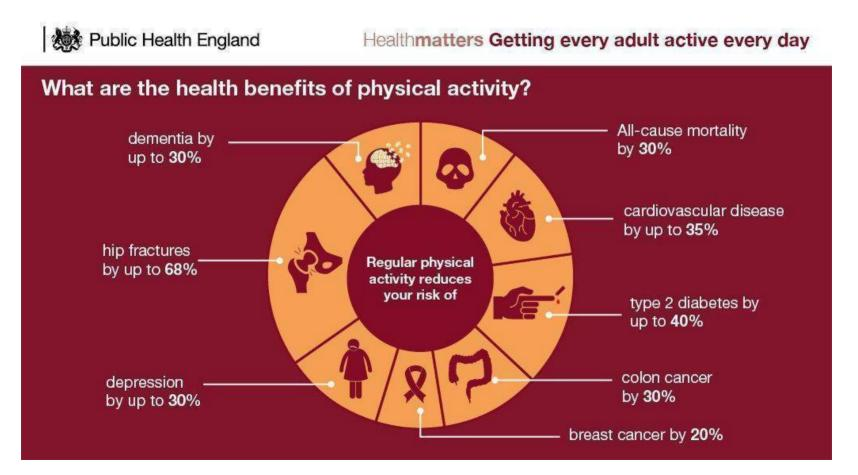


Noise Pollution

Engines Tires rolling Potholes & Bumps

Recording: Tappan Zee Bridge from 1.5 miles away





BIKETARRYTOWN



Expensive

Owning & operating a car costs ~\$10,000 per year

\$220 b for highway construction & maint. in 2012

(AAA) (USDOT, "2015 Conditions and Performance")





@Hackneycyclist

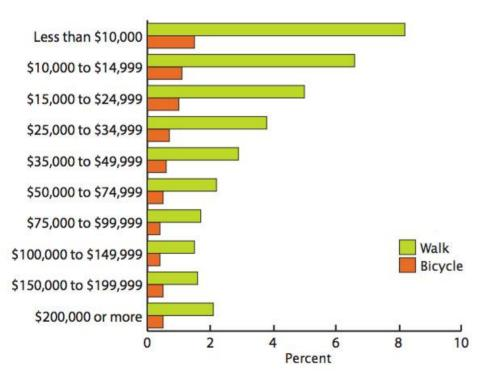
Social Capital

Walking, cycling & transit gets us out in the world

Engage neighbors & strangers

Increases trust and community participation

BIKETARRY



Social Equity

Lower-income people commute by bike & foot more

Safe infrastructure means affordable access to more jobs

(Census Bureau, American Community Survey, 2008-2012)





Independence

1/3 of people can't drive

- young
- old
- disabled
- poor

Give people freedom to travel





(-)



@bikeabout

Each Cyclist Spends More

<u>Shop</u>	<u>Bike</u>	<u>Car</u>
Convenience	\$82	\$69
Bars	\$82	\$41
Restaurants	\$48	\$40

Monthly spending. (Clifton, et al, "Consumer Behavior and Travel Choices," TRB, 2013)





	Age Groups											
Rank	<1	1-4	5-9	10-14	15-19	20-24	25-34	35-44	45-54	55-64	65+	All Ages
1	Unintentional Suffocation 1,024	Unintentional Drowning 425	Unintentional MV Traffic 319	Unintentional MV Traffic 476	Unintentional MV Traffic 2,560	Unintentional Poisoning 5,268	Unintentional Poisoning 20,938	Unintentional Poisoning 21,943	Unintentional Poisoning 18,078	Unintentional Poisoning 15,030	Unintentional Fall 36,508	Unintentional Poisoning [drug overdose] 87,404
2	Homicide Unspecified 104	Unintentional MV Traffic 284	Unintentional Drowning	Suicide Suilocation 312	Hermicide Firearm 2,417	Unintentional MV Traffic 4,181	Unintentional MV Traffic 7,929	Unintentional MV Traffic 6,031	Unintentional MV Traffic 5,421	Unintentional MV Traffic 5,942	Unintentional MV Traffic 7,480	Unintentional Fall 42,114
3	Unintentional MV Traffic 72	Unintentional Suffocation 118	Homicide Firearm 91	Suicide Firearm 224	Unintentional Poisoning 1,396	Homicide Firearm 3,549	Homicide Firearm 6,158	Homicide Firearm 3,540	Suicide Firearm 3,418	Suicide Firearm 3,889	Suicide Firearm 6,472	Unintentional MV Traffic 40,698
4	Homicide Other Spec., classifiable 68	Homicide Unspecified 108	Unintentional Fire/burn 60	Homicide Firearm 218	Suicide Firearm 1,069	Suicide Firearm 2,104	Suicide Firearm 3,901	Suicide Firearm 3,215	Suicide Suffocation 2,086	Unintentional Fall 3,140	Unintentional Unspecified 4,839	Suicide Firearm 24,292
5	Undetermined Suffocation 38	Homicide Firearm 75	Unintentional Suffocation 38	Unintentional Drowning 91	Suicide Suffocation 783	Suicide Suffocation 1,131	Suicide Suffocation 3,063	Suicide Suffocation 2,597	Homicide Firearm 1,783	Suicide Suffocation 1,493	Unintentional Poisoning 4,618	Homicide Firearm 19,384
6	Unintentional Drowning 34	Unintentional Fire/burn 75	Unintentional Other Land Transport 33	Unintentional Other Land Transport 52	Unintentional Drowning 265	Unintentional Drowning 328	Undetermined Poisoning 869	Undetermined Poisoning 903	Unintentional Fall 1,282	Suicide Poisoning 1,165	Unintentional Suffocation 3,723	Suicide Suffocation 12,495
7	Undetermined Poisoning 33	Unintentional Pedestrian, Other 54	Homicide Unspecified 27	Unintentional Poisoning 52	Suicide Poisoning 181	Suicide Poisoning 295	Suicide Poisoning 789	Suicide Poisoning 844	Suicide Poisoning 1,140	Homicide Firearm 992	Adverse Effects 3,560	Unintentional Suffocation 6,768

(Leading Causes of Injury Death, United States, 2020. Source: WISQARS by the CDC)

So, uhh, what do we do about it?



Principles




Most Trips Are Short

19% < 1 mile
34% < 2 miles
46% < 3 miles
54% < 4 miles
66% < 6 miles

(Our tabulation of person trips, USDOT, 2017 National Household Travel Survey)



Principles



Stop forcing people to drive



There is no set number of cars that has to be accommodated





Travel choices are shaped by public policy

BIKE TARRYTOWN

IT'S NOT HOW MUCH SPACE YOU HAVE

IT'S HOW YOU-USE IT

Tweede Weteringdwarsstraat, Amsterdam. 1969 & 2018 (Amsterdam City Archives & Martijn Duineveld)

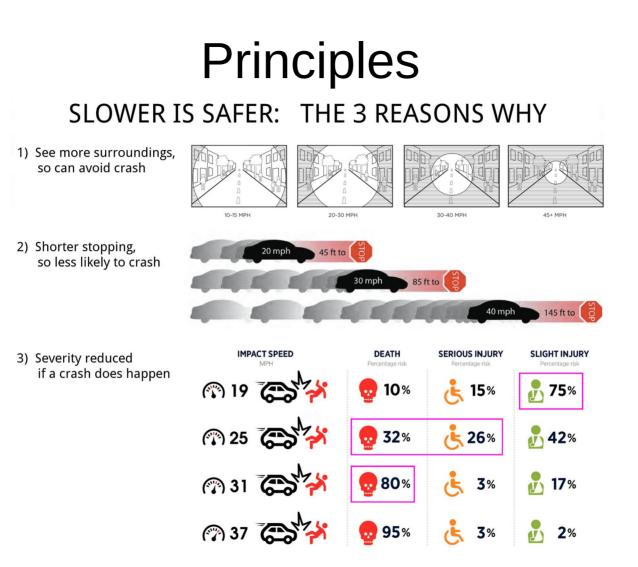
South Strate State State

People who bike aren't a fixed number of constituents to be placated



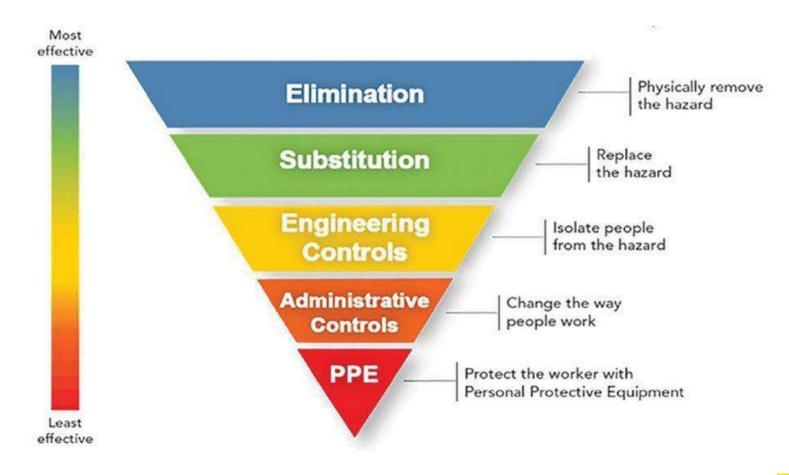
We are an untapped resource to be cultivated





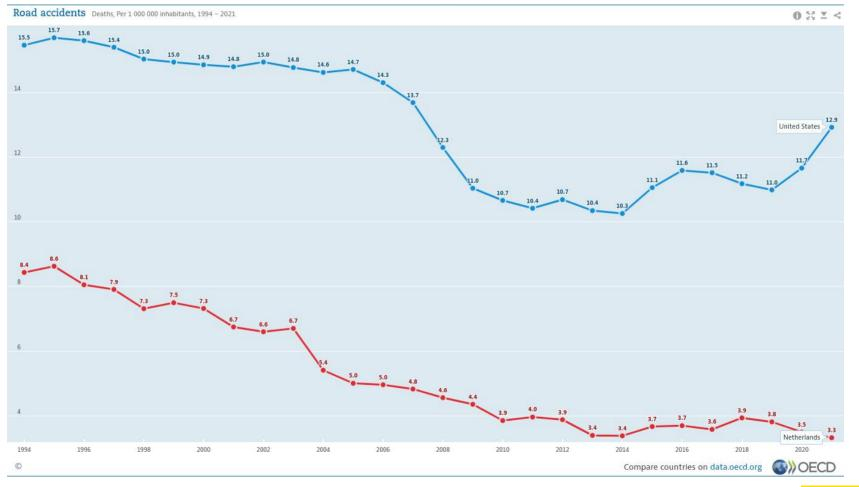


Principles



BIKETARRYTOWN

Principles



BIKE TARRYTOWN

What Would Netherlands Do?



Safe Systems: separate modes, control speed, handle one conflict at a time







Calming: Major Road

- 't Goylaan in Utrecht
- Reconstructed in 2016
 - 4 lanes \rightarrow 2 lanes
 - Lanes now 10' 8" wide (3.25 m)
- US engineers demand 12', but
 - US guidelines say 10' is OK
 - Research shows 10' is safest
 - Truck widths: US = EU

(USDOT, "Flexibility in Highway Design," 2004) (Karim, "Narrower Lanes, Safer Streets," 2015)





Calming: Minor Road







Calming: Residential Access









@QAGreenways



Filtering









Utrechts Archief

People Only: Core Area







Transit

Frequency is freedom ~ 40 trains in 45 min. @ 8 pm Mon.

Early morning & late night

Proof of Payment





Transit: Local

Safe walking/cycling network

Shelters & seats

Information

Bike parking (maybe)



Solutions



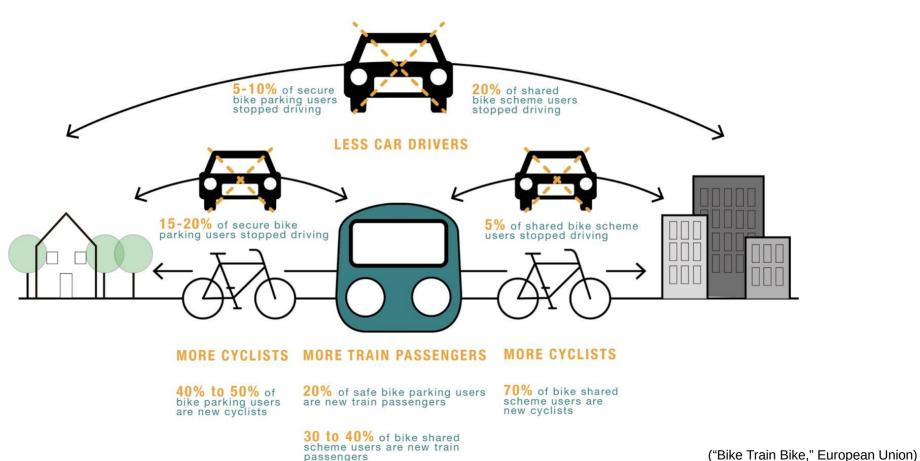


Transit: Regional

- Local transit connections
- Safe walking/cycling network
- Lots of bike parking
 - 12k in 1 garage (+20k more)
 - \leftarrow 200 spaces, village pop. 1.5k
- Reliable, cheap bike share
 - Bike is yours for 24 hrs. for €5

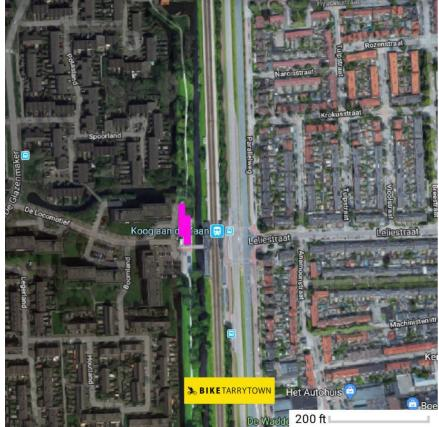


Solutions



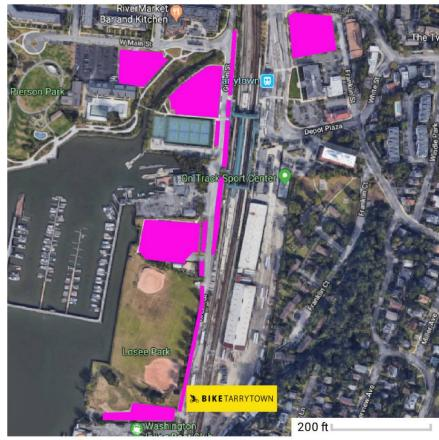


Solutions



624 bike parking spaces

Koog aan de Zaan, Netherlands. Population 12,000.



709 car parking spaces

Tarrytown, United States. Population 11,000.











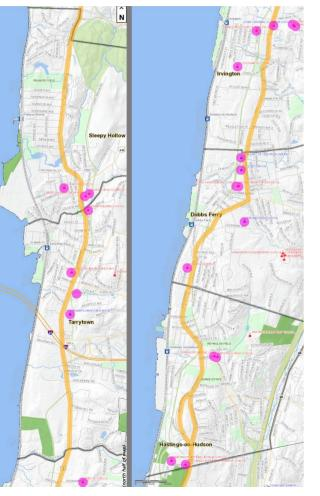
Broadway Crashes

~150 non-fatal crashes / year societal cost \$2.7m

3 people killed since 2012 \$5m drained from community

> (NYSDOT ALIS, 2007-2016, Sleepy Hollow - Hastings-on-Hudson. News reports.) (National Safety Council, Guide to Calculating Costs)





Schools

23 schools next to / close to Rt 9



- Conceived in 2016 by residents
- Sleepy Hollow Hastings
- Make Rt. 9 safe to walk/bike on/across
- Steering Committee: 3 / village
- Grant from New NY Bridge (\$150k)
- Hired consultant (Nelson\Nygaard)
- 4 meetings for public input
- 2 public surveys
- Final report released November 2018



Route 9 Project - Phase 2



- Aligned the Mayors (TT Hastings)
- Aligned County Executive & Legislators
- Aligned State Assembly & Senators
 - Senator Andrea Stewart-Cousins
- Lobby Governor
- Pressure State Dept of Transportation
- DOT is hiring consultant (WSP)
- Scoping and preliminary engineering
- Start June 2023, approve June 2024





@MagBebronne



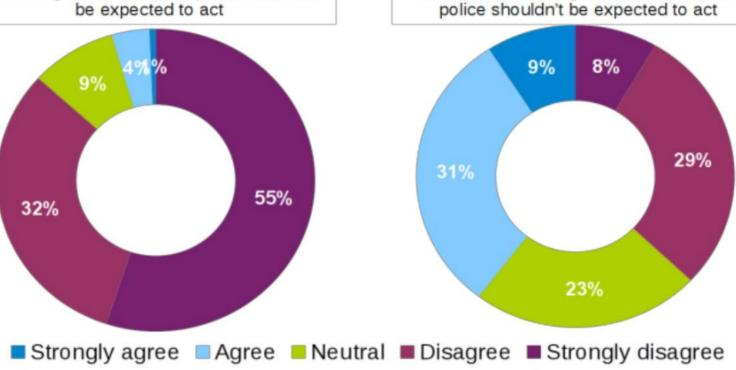








(Ai) If somebody leaves their **car** in the street and **it gets** stolen, it's their own fault for leaving **it** there and the police shouldn't be expected to act



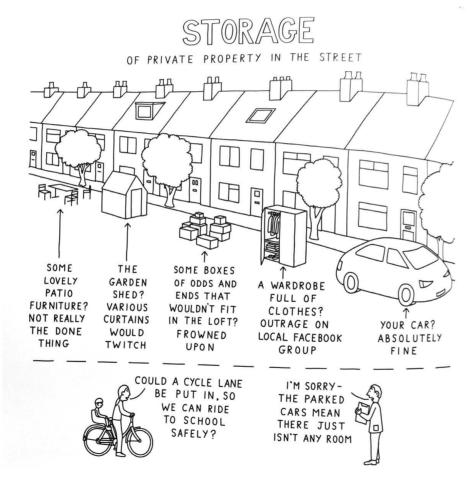
(Walker, Tapp, Davis: "Motonormativity: How social norms hide a major public health hazard," 2023)

(Aii) If somebody leaves their belongings

in the street and they get stolen, it's their

own fault for leaving them there and the

BIKE TARRYTOWN







- Parking Mandates
- Traffic Engineers
 - AASHTO "standards"
 - Level of Service
- Streets are public space



BIKETARRYTOWN

THINGS KIDS HAVE SACRIFICED FOR DRIVERS

- PLAYING ON THEIR STREET
 - SAFE SCHOOL STREETS
 - WALKING TO SCHOOL
 - BIKING TO SCHOOL
 - WALKING TO THE PARK - RANDOM PLAY
 - CROSSING THE STREET
 - PLAYING AT NIGHT
 - INDEPENDENCE
 - QUALITY STREET LIFE
 - AIR QUALITY

- ETC.....

THINGS DRIVERS HAVE SACRIFICED FOR KIDS



CHANGE IS SCARY, BUT WORTH IT

Before Street Enhancements "It would be devastating for businesses. If people can't park, it will put people off." After Street Enhancements "The road has become more vibrant with the increase in pedestrians and cyclists."

Steve Robson, Acorn Hardware, Jesmond, UK (Sustrans)



Further Resources

- Our Streets Dobbs Ferry
- StreetFilms (YT: StreetfilmsCommunity)
- Bicycle Dutch (YT: BicycleDutch)
- Not Just Bikes (YT: NotJustBikes)
- Dutch Cycling Embassy (YT: cycling_embassy)
- Mobycon (YT: Mobycon)
- The High Cost of Free Parking
 - book by Donald Shoup
 - video primer by <u>Vox on YouTube</u>

